

357 FORDING ISLAND ROAD OKATIE, SOUTH CAROLINA 29909



To: Chief Paul Boulware BTFD Board of Directors

From: Assistant Chief Adam Corn

**Date:** February 20, 2024

Re: Board Report - Operations

Ladies & Gentlemen,

Please find attached a total of five statistical reports:

- 1. An Incident Analysis Report for January 2024 consisting of an Analysis breakdown by Incident Type.
- 2. An Incident Analysis Report for January 2024 consisting of an Analysis breakdown by District.
- 3. A Response Times Report for January 2024 showing 90th Percentile Alarm Handling, Turnout, Travel, and Overall Emergent Responses.
- 4. A Volume Heat Map Report showing the volume location of incidents occurring over the last 12 months.
- 5. A Response Time Heat Map Report showing response times occurring over the last 12 months.

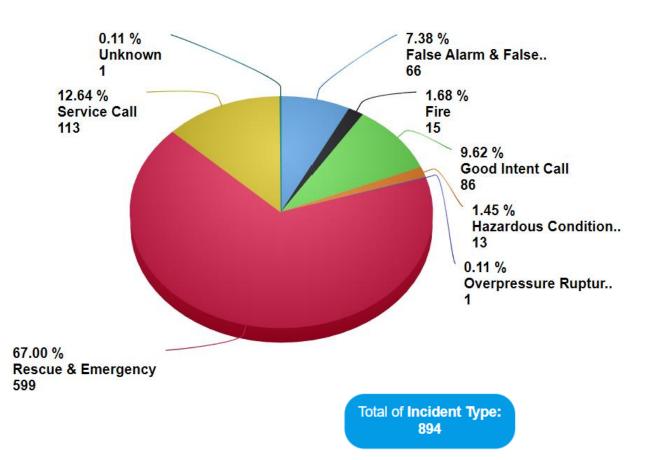
If you have any questions with respect to any of these reports, please do not hesitate to ask.



357 FORDING ISLAND ROAD OKATIE, SOUTH CAROLINA 29909



## Incident Responses by Type January 2024

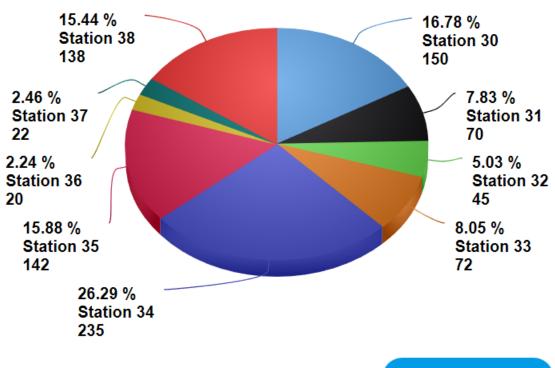




357 FORDING ISLAND ROAD OKATIE, SOUTH CAROLINA 29909



## Incident Responses by Station January 2024



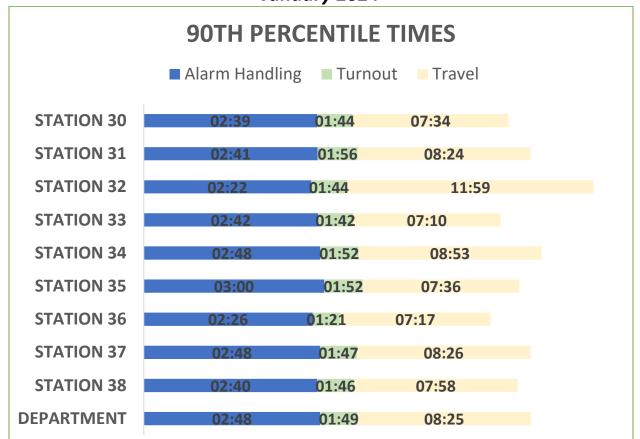
Total of Station: 894



357 FORDING ISLAND ROAD OKATIE, SOUTH CAROLINA 29909



## 90<sup>th</sup> Percentile Response Times Report January 2024



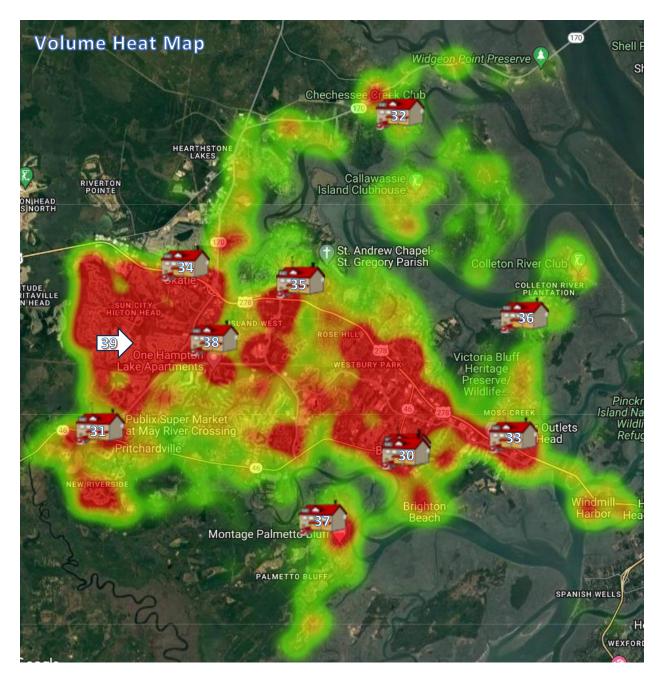
	Alarm Handling	Turnout	Travel	Total Response	Count
STATION 30	02:39	01:44	07:34	13:29	132
STATION 31	02:41	01:56	08:24	13:11	54
STATION 32	02:22	01:44	11:59	15:42	35
STATION 33	02:42	01:42	07:10	14:18	36
STATION 34	02:48	01:52	08:53	12:16	181
STATION 35	03:00	01:52	07:36	12:47	114
STATION 36	02:26	01:21	07:17	10:42	14
STATION 37	02:48	01:47	08:26	12:05	20
STATION 38	02:40	01:46	07:58	11:24	110
DEPARTMENT	02:48	01:49	08:25	12:58	696



357 FORDING ISLAND ROAD OKATIE, SOUTH CAROLINA 29909



# Incident Responses Heat Map Last 12 Months





357 FORDING ISLAND ROAD OKATIE, SOUTH CAROLINA 29909



# Response Time Heat Map

Last 12 Months

